# A digital twin based on Land Administration

Ping Mao, **Peter van Oosterom**, and Azarakhsh Rafiee

12<sup>th</sup> Int FIG Workshop on LADM & 3D LA 24-26 Sept'24, Kuching, Malaysia





#### Who are the 3D LA users and what do they want?

Users are interested in apartment building and its surrounding

- Buyers can see the exact location of the apartment building, including surrounding green spaces and the distance to neighboring structures. This easy information access will support buyers' purchasing decisions
- Notaries use 3D models to examine property parcel's boundary and adjacent areas in detail, ensuring the accuracy of legal documents during real estate transactions
- Investors evaluate the potential for property appreciation by analyzing the nearby facilities, influencing their decision to purchase the property



#### Digital Twin and 3D Land Administration

Digital twin improves the visualization and understanding of the complexities in 3D Land Administration via 3D models, updated information, decision support...

Missing functionally in earlier reported 3D LA work (next to fine functionality: 3D pan, zoom, rotate, selecting objects, slicing, select floor, underground, query by name,...):

- 1. Switch on/off physical objects to provide reference for legal spaces in a building (and surrounding buildings in a lower detail, depending on distance)
- 2. Next to spatial information also core administrative information of selected entities (in form of a LADM instance level diagram/ graph)
- Support real time changes: directly show updates of administrative information, show daylight situation at different dates and times



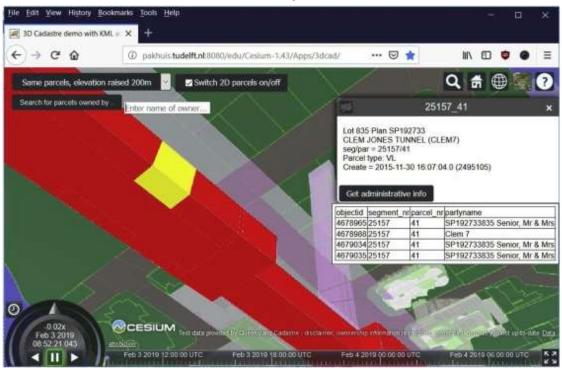
#### Content

- 1. Related Work
- 2. Prototype Development
- 3. Functionality Overview
- 4. Usability Testing
- 5. Conclusion and Future Work



#### Related work

3D Land Administration Prototype Brisbane, Queensland

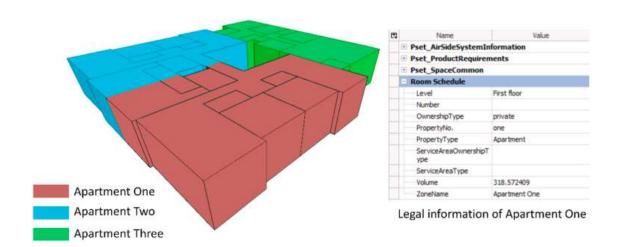


- 3D building data is mainly extracted and constructed from survey plans (in PDF or TIFF files) and stored in LADM database
- Legal/ administrative information is presented in table form in 3D web user interface



#### Related work

#### Modelling building ownership boundaries within BIM environment



Alattas, et al. (2021)

- 3D building data is IFC files
- Enrich IFC for each building unit with closed space and identifier (user defined properties)
- Converted geometry from IFC into PostgreSQL/LADM database



#### Related work

#### BIM Legal Prototype by Dutch Notaries

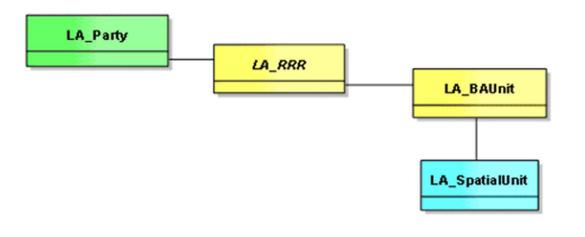


https://bpd2.ogdb.nl/bpd/project/9531/landgoed-hoevesteijn

- Provide 2 modes, physical space and legal space
- LADM is not considered
- Surrounding information is not considered



### Methodology: LADM



Lemmen, C. (2012).

The Land Administration Domain Model (LADM, ISO 19152) is a conceptual model focused on the legal and geographical aspects of land administration

It provides packages that describe the framework of land administration

The three main packages of LADM are the Party Package (green), the Legal/Administrative Package (yellow), and the Spatial Unit Package (blue)



### Methodology: Digital Twin



A digital twin is a virtual 3D representation of real-world asset(s) that includes both static and dynamic data

- Dynamically update real-time basic property information and legal information
- Sunlight simulation
- Enhances decision-making processes



### Methodology: Virtual Globes



With the development of 3D web-based applications, virtual globes have emerged as a new medium for visualizing and interacting with geographic data

Several WebGL-based virtual globes have been developed to facilitate crossplatform and cross-browser applications, including Cesium

Cesium is an open-source JavaScript library that enables the creation of 3D virtual globes and 2D maps in web browsers

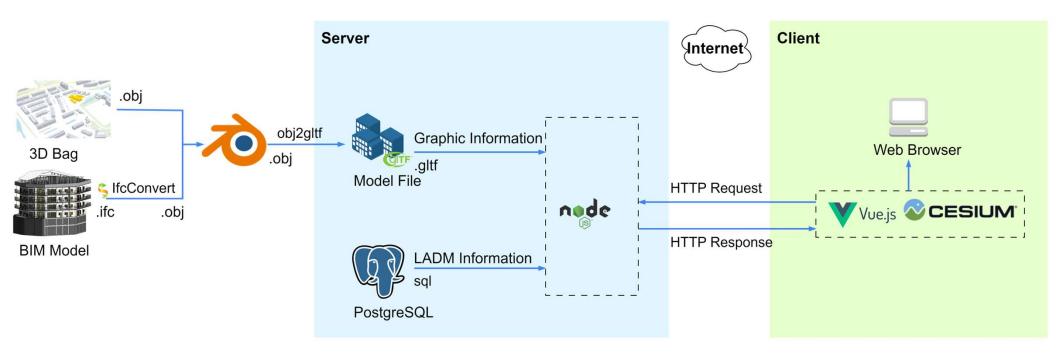


#### Content

- Related Work
- 2. Prototype Development
- 3. Functionality Overview
- 4. Usability Testing
- 5. Conclusion and Future Work



### **System Architecture**



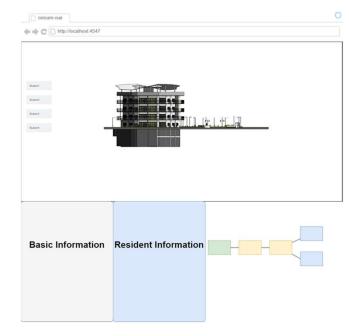


### Prototype Design

Step 1: LADM Database and Data Preparation

Step 2: User Interface Development
The user interface was developed using Vue.js and Cesium
to provide an interactive and intuitive experience for users

Step 3: Webserver Development
The backend of the system was developed using Node.js,
handling data requests and serving as the intermediary
between the frontend and PostgreSQL database and file



#### Step 4: Testing

- Component Verification: Test each system component for correctness and functionality.
- Meetings to gather feedback and make necessary adjustments to improve usability and functionality.
- ✓ Usability testing: Test if users can complete tasks and evaluate their satisfaction



#### Information Flow

Integrate the LADM information from the database with the 37

1. Load Models and Set IDs: assign a unique ID to each 3D model and bin user clicks on a model, the ID of the selected model can be

2. Basic information in .json file Store the basic information of the properties in a JSON file, of information has a unique ID corresponding to the model ID

```
3. LADM Info v2: {"101" => Array(1)}

When loadin( value: Array(1)

access option Apartment_id:
```

```
> 1: {"Roof" => Array(1)}
v2: {"101" => Array(1)}
key: "101"
value: Array(1)
v0:
    Apartment_id: "101"
    Current_Owner: true
> LA_BAUnit_id: {id: '3', beg}
> LA_Party_id: {Party_id: '02}
> LA_RRR_id: {rID: 'right03',}
> LA_SpatialUnit_Apartment_
> LA_SpatialUnit_Parkinglot
Party_name: "Mary"
```

▶ 0: ["Parcel" => Array(1)]

"list": [

"id": ":

"Apartmen

"Number

"Area liv

"SpaceTyp

"Balcony

"Status"

"Apartmen

"parking

▶ 1: {"Mary" => Array(2)}
▶ 2: {"Jack" => Array(3)}
▶ 3: {"Luna" => Array(1)}

▶ 6: ["Alex" => Array(1)}

{"James" => Array(1)}

{"Henry" => Array(2)}

{"John" => Array(1)}

▶ 8: {"William" => Array(1)}

▶ 9: {"Jessica" => Array(1)}

▶ 15: {"Damien" => Array(1)}

▶ 18: {"Jackson" => Array(1)}
▶ 19: {"Alice" => Array(1)}

{"Tom" => Array(1)} {"Lucas" => Array(1)}

{"Victoria" => Array(1)}

{"Linda" => Array(1)}

{"Bella" => Array(1)} {"Ella" => Array(1)}

{"Charlie" => Array(1)}

▶ 0: {"Association of owners" => Array(6)}

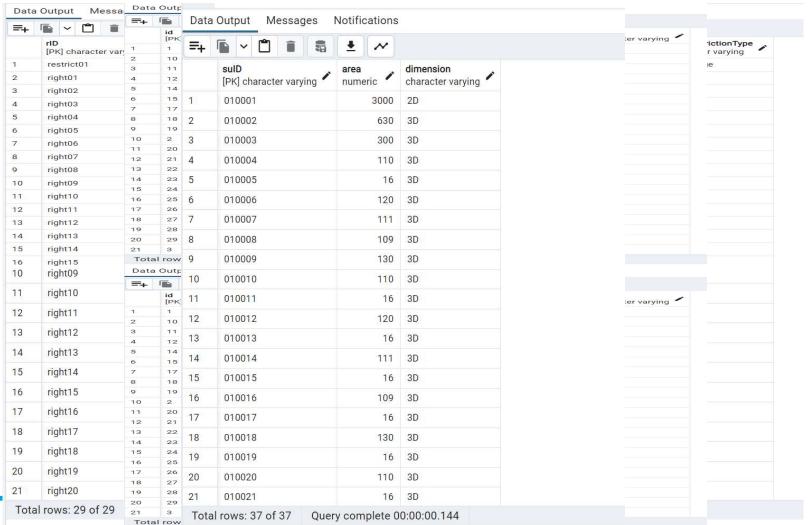
▼ [[Entries]]



LA\_RRR:right05 LA\_RightType:Ownership share:1/1 beginLifespanVersion:20150219,09:16 endLifespanVersion:99999999,23:59 LA\_RRR:right06 LA\_Party: Jack LA\_RightType:Ownership Party\_id: 03 share:1/1 LA\_PartyType:naturalPerson beginLifespanVersion:20160105,12:41 endLifespanVersion:99999999,23:59 LA RRR:right07 LA\_RightType:Ownership share:1/1 beginLifespanVersion:20170415,14:32 endLifespanVersion:99999999,23:59 LA\_RRR:right08 LA Party: Sophia LA\_RightType:Lease Party\_id: 04 share:1/1 LA\_PartyType:naturalPerson beginLifespanVersion:20170901,09:00 endLifespanVersion:20190901,23:59 LA\_RRR:right09 LA\_Party: Mia LA RightType:Lease Party id: 05 share:1/1 LA PartyType:naturalPerson beginLifespanVersion:20180601,09:00 endLifespanVersion:20190901,23:59 LA RRR:right10 LA Party: Ella LA\_RightType:Lease Party id: 05 share:1/1 LA\_PartyType:naturalPerson beginLifespanVersion:20180601,09:00 endLifespanVersion:20190901,23:59

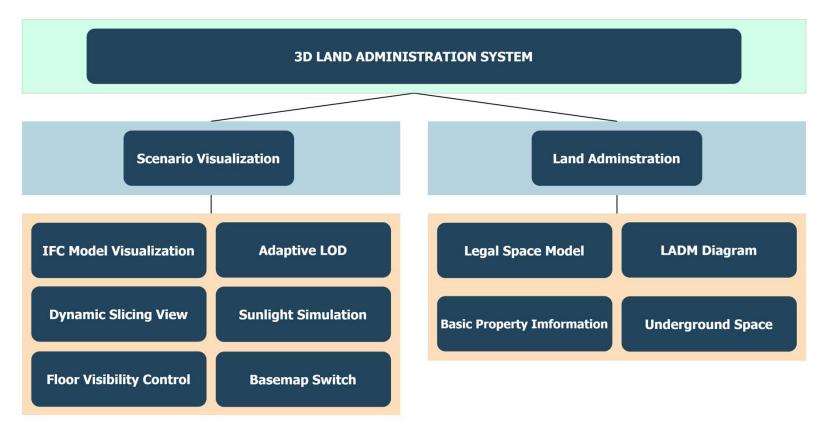
LA BAUnit LA SpatialUnit:apartment103 suID:010007 uID:005 beginLifespanVersion:20150219,09:16 area:111 endLifespanVersion:99999999,23:59 dimension:3D LA BAUnit LA\_SpatialUnit:apartment104 uID:006 suID:010008 beginLifespanVersion:20160105,12:41 area:109 endLifespanVersion:99999999,23:59 dimension:3D LA BAUnit LA\_SpatialUnit:apartment105 suID:010009 uID:007 beginLifespanVersion:20170415,14:32 area:130 dimension:3D endLifespanVersion:99999999,23:59

#### **Database**





### **System Functions**





#### Content

- 1. Related Work
- 2. Prototype Development
- 3. Functionality Overview
- 4. Usability Testing
- 5. Conclusion and Future Work



#### Load BIM Models




3D Physical Model

Clarify the physical structure of the building



### Show legal spaces



3D Legal Model

Clarify property boundaries and apartment rights



### 3D Surrounding Building Model Switch





This function allows users to control and switch between different Levels of Detail (LOD). Users can toggle the visibility of various LOD models to view the building at different detail levels based on their preferences

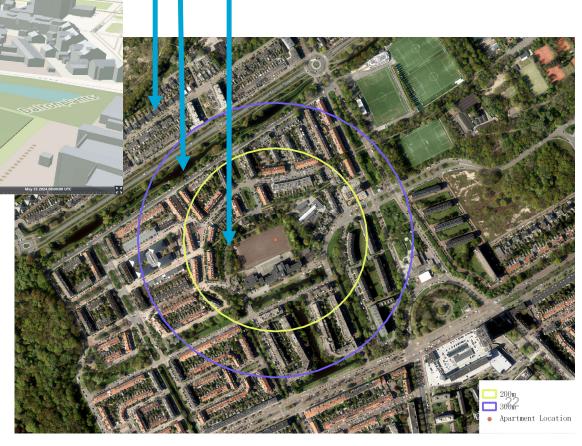
### 3D Adaptive Building Model Switch



• Within 200 meters: Displays the highest level of detail

- Between 200m and 300m: Displays a moderate level of detail
- Beyond 300m: Uses a simplified model





LOD1.2

LOD1.3

LOD2.2

### Floor Visibility Control





This function allows users to control the visibility of different floors in a multistorey building model. Users can toggle between viewing the entire building, specific floors based on their preferences

### **Sunlight Simulation**



Follow system time



This function allows users to dynamically view the effects of sunlight at different times of the day, thereby enhancing decision-making

### **Sunlight Simulation**



User can select time



- It helps architects evaluate overall sunlight exposure and potential shading from surrounding structures to optimize building designs
- It helps potential apartment buyers make purchasing decisions based on property lighting conditions

### **Dynamic Slicing View**





This function enhances 3D cadastral visualization, allowing users to interactively slice through multi-story buildings and view cross-sections from a vertical perspective

### **Dynamic Slicing View**





Overlay effect showing selected floor

### Visualizing underground space

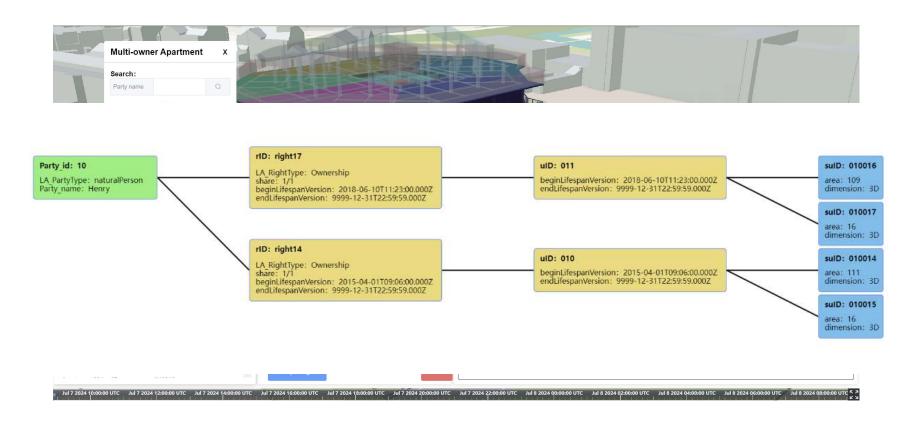


Turn on the 'transparency' button



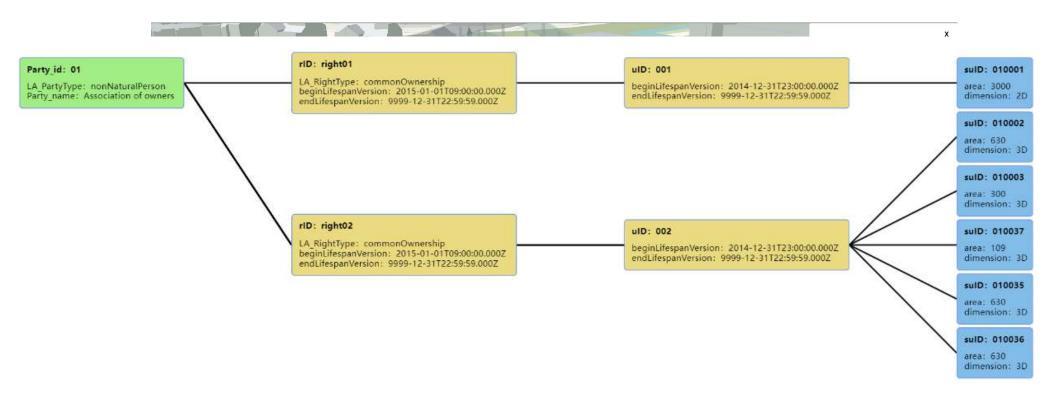
- This feature overcomes the limitation of 2D cadastral maps that hide underground information
- It provides users with a more intuitive and clearer view of underground space, allowing them to view underground garages, utilities, etc.

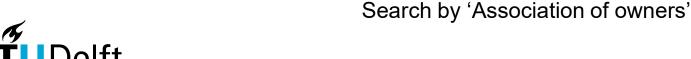
### LADM Data Display: Spatial Query by Click on Apartment





#### LADM Data Display: Textual Query by Party Name





AntV G6 Graph Visualization Engine

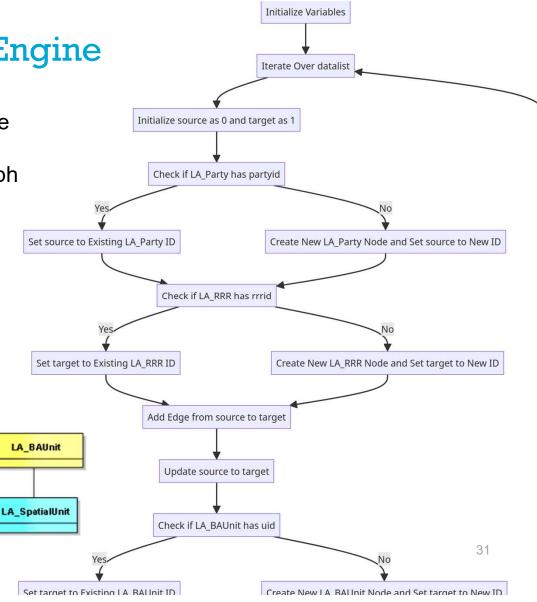
This method is designed to convert the data to the nodes and edges format required by AntV G6, in order to meet the specifications of the LADM graph

 Adds nodes sequentially in the order of LA\_Party, LA\_RRR, LA\_BAUnit, and LA\_SpatialUnit based on LADM

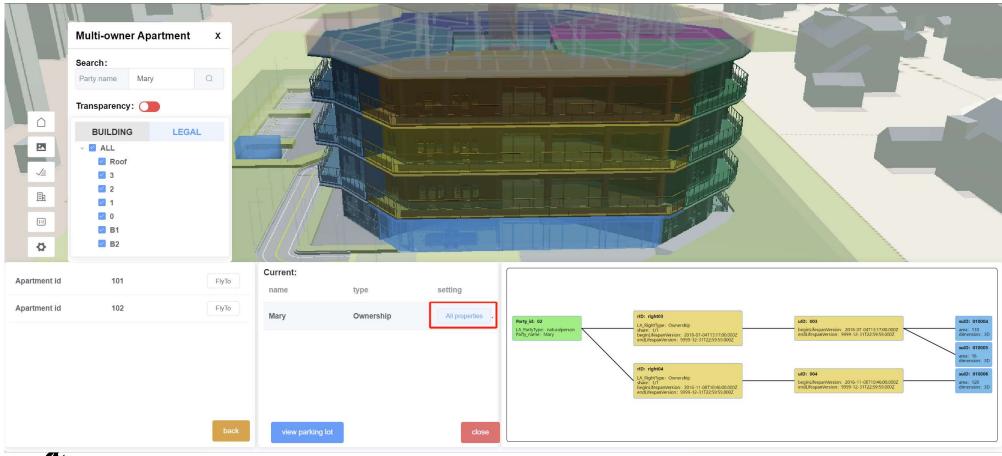
 Add edge: Specifies the source and target for each edge to ensure the correct relationships between nodes

http://g6-v3-2.antv.vision



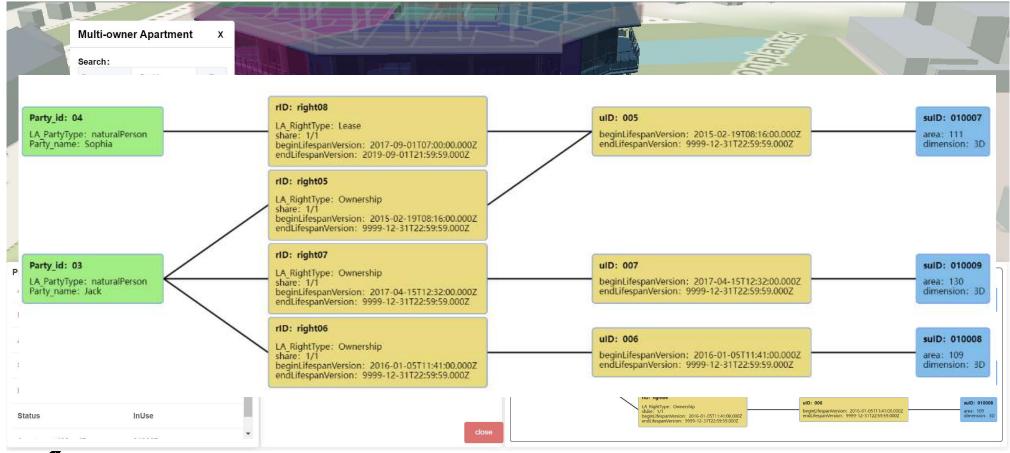


### Search by Party Name (Result Apartment and Carpark)



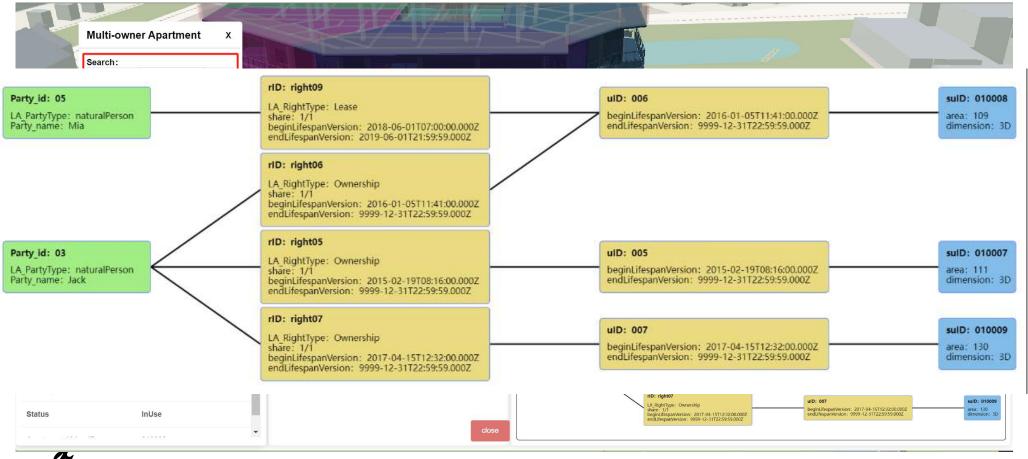


### Search Result Multiple Owners





### Search by Apartment Identification





#### Search Showing Both Current And Previous Information





#### Content

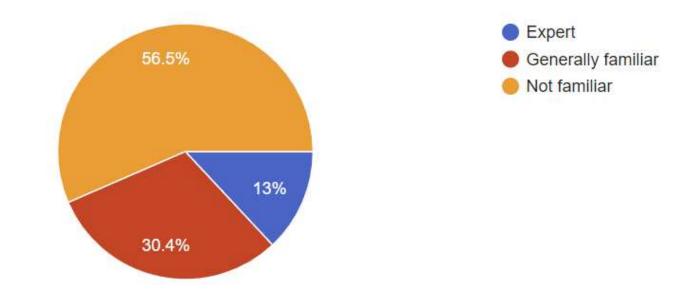
- 1. Related Work
- 2. Prototype Development
- 3. Functionality Overview
- 4. Usability Testing
- 5. Conclusion and Future Work



#### **Usability testing**

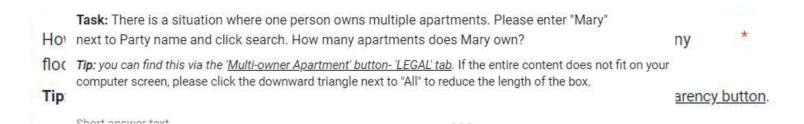
A total of 23 participants took part in the usability testing after invitation send to the FIG WG LADM and 3D LA members (June 2024)

The results show varying levels of familiarity with the contents of LADM:





#### Instructions and Responses via Google Form



If this digital twin system were to be redesigned, what features would you suggest? Please provide your suggestions for redesigning or enhancing the system.

## Detailed answer text

Task: In which year did Lucas sell his apartment? \*

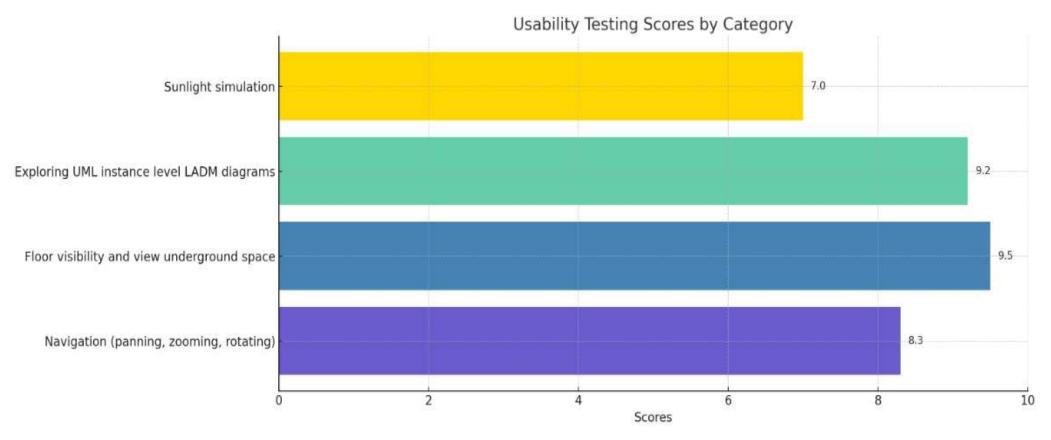
Short answer text



Task: What is the RRR type for a bank? \*

Tip: Please search for 'Bank' in the Party name field.

### Usability Testing, Functionality Rated by Users





#### **User Feedback and Suggestions**

Timeline:

Prefer a time slider over a time selector for timeline

Search Function:

Enable the Enter key for search functionality in addition to the search icon; Add prompts about case sensitivity in searches; A general search bar

- Additional 3D objects with legal spaces:
   Incorporate more types of 3D RRRs, such as: Tunnels, Airspace, Mining rights
- First-person view:
   Add a first-person view to navigate inside buildings



#### Content

- 1. Related Work
- 2. Prototype Development
- 3. Functionality Overview
- 4. Usability Testing
- 5. Conclusion and Future Work



#### Conclusion

This study developed a multifunctional 3D Land Administration System

The most significant feature of this system is that it provides UML instance level LADM diagram in a clearer way, and can explore the building and the surroundings with adaptive LoD according to distance

The research utilizes BIM models in IFC format as spatial data input, the LADM data is store in a DBMS and employs Cesium create 3D geospatial application and web-based visualization, allowing for a broader user experience







#### **Future Work**

- 1. Address the challenges of complex real-world legal data, beyond the hypothetical data used in this study
- 2. Explore the inclusion of graphic data directly within the database
- 3. Explore more 3D legal spaces such as air rights, underground utilities, and mining concessions
- 4. Extend the system to include valuation and spatial plan



#### References

3D sales viewer url: <a href="https://bpd2.ogdb.nl/bpd/project/9531/landgoed-hoevesteijn">https://bpd2.ogdb.nl/bpd/project/9531/landgoed-hoevesteijn</a>

Alattas, A., Kalogianni, E., Alzahrani, T., Zlatanova, S., & van Oosterom, P. (2021). Mapping private, common, and exclusive common spaces in buildings from BIM/IFC to LADM. A case study from Saudi Arabia. Land Use Policy, 104, 105355.

Cemellini, B., van Oosterom, P., Thompson, R., & de Vries, M. (2020). Design, development and usability testing of an LADM compliant 3D Cadastral prototype system. Land use policy, 98, 104418.

Stoter, J., Ploeger, H., Roes, R., van der Riet, E., Biljecki, F., Ledoux, H., ... & Kim, S. (2017). Registration of multi-level property rights in 3D in the Netherlands: Two cases and next steps in further implementation. ISPRS International Journal of Geo-Information, 6(6), 158.

Lemmen, C. (2012). A domain model for land administration.

12dsynergy(2022) . Digital twin image url: <a href="https://www.12dsynergy.com/innovation-showcase/digital-twins-explained">https://www.12dsynergy.com/innovation-showcase/digital-twins-explained</a>

